## Harlow's **Local Development Framework**

## **Core Strategy Workshop** October 2009





## Why are we here today ?

Need to

- Meet the requirements of East of England Plan
- Ensure the Community has their say
- Meet the existing and future needs of the community
- Identify the issues planning process needs to address
- Develop policies to address existing and future issues
- Develop a land use blueprint for the future
- Prepare a new local development framework to achieve this





#### Harlow – Some facts!

- More people commute to Harlow to work than commute out
- 59% of journeys by car, 11% by public transport <u>but</u> some roads are over capacity
- Extensive footpath and cycle networks <u>but</u> there are gaps!
- Extensive green wedge network and surrounded by land designated Green Belt
- We have 2 SSSI's and 2 Local Nature Reserve's
- Population of district 78,100 and contains some 35,000 dwellings •
- 17% on waiting lists and general shortage of family housing
- Over 60's will account for 37% of overall population over the next 15yrs •
- Harlow is the 3rd most deprived district in Essex
- Unemployment levels 5.7% (2008) is higher than regional and national levels
- Major employers include GlaxoSmithKline, Harlow District Council and **Princess Alexandra Hospital**





#### What are Local Development Frameworks?

Forms part of the Statutory Development Plan


- guides development to appropriate locations
- forms basis for development control decisions







## **Regional Spatial Strategy (RSS)**



- Approved East of England Plan
- Published 12<sup>th</sup> May 08
- Sets the development strategy for the region, including Harlow, in terms of:
  - Housing
  - Jobs •
  - Transport
  - Environment






## East of England Plan - Key issues for Harlow

- Policy HA1 relates to Harlow
- 16,000 additional homes to 2021 for the Harlow Area
- Urban extensions identified to the south west, east and north of Harlow
- 56,000 additional jobs (Harlow, Braintree, Brentwood, Chelmsford, Epping Forest, Maldon and Uttlesford)
- Coordinated working required with East Hertfordshire DC and Epping Forest DC to deliver growth requirement





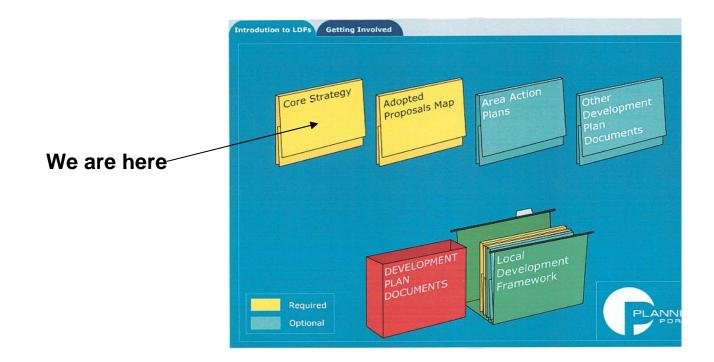
#### Local Development Framework (LDF)







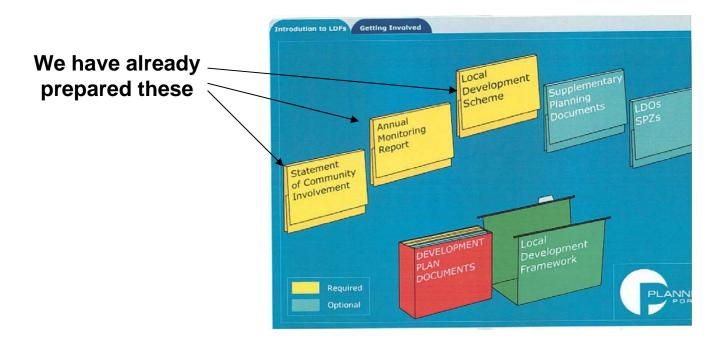
#### Key Development Plan Documents (DPD's)







# Other Local Development Documents (LDD's)







## **Core Strategy DPD's**

- Integrated set of objectives and policies
- Map showing general directions of growth and constraints
- Based on assessment of economic, social and environmental needs of an area Underpinned by an evidence base
- Produced through community involvement and consultation
- Accompanied by Sustainability Appraisal (SA)
- Agreed following independent examination by an Inspector





#### **Examination will test of soundness**

"Justified" means that the document must be:

- founded on a robust and credible evidence base
- the most appropriate strategy when considered against reasonable alternatives

"Effective" means that the document must be:

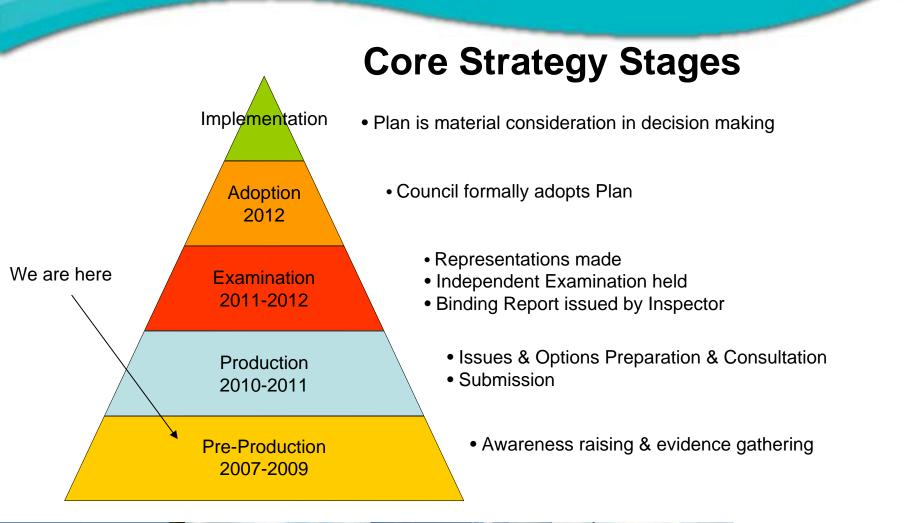
- deliverable (realistic, identify delivery bodies )
- flexible (respond to changing circumstances)
- able to be monitored

"National Policy" means:

- Conformity with East of England Plan
- Government guidance











#### **Emerging spatial themes**

- Place shaping How Harlow will look in the future
- *Housing* Meeting need and improving quality
- *Prosperity -* Meeting and improving employment opportunities
- Infrastructure Provision at the right place at the right time
- Lifestyles Meeting wider community needs in a sustainable way





## So what's happening?

- Series of workshop events to identify issues
- Review key strategies that need to be considered
- React to evidence base findings
- Resolve cross cutting issues
- Identify realistic policy and development options
- Formal public consultation on Issues/Options doc Spring 2010
- Thanks for listening



